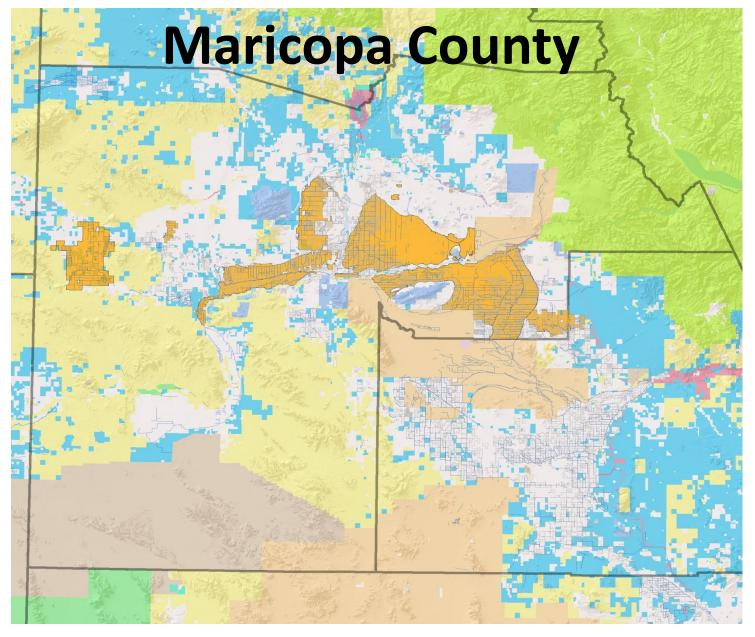
Maricopa County Market Trends

Shawn T. Wood, ARA
Ag Land Specialist



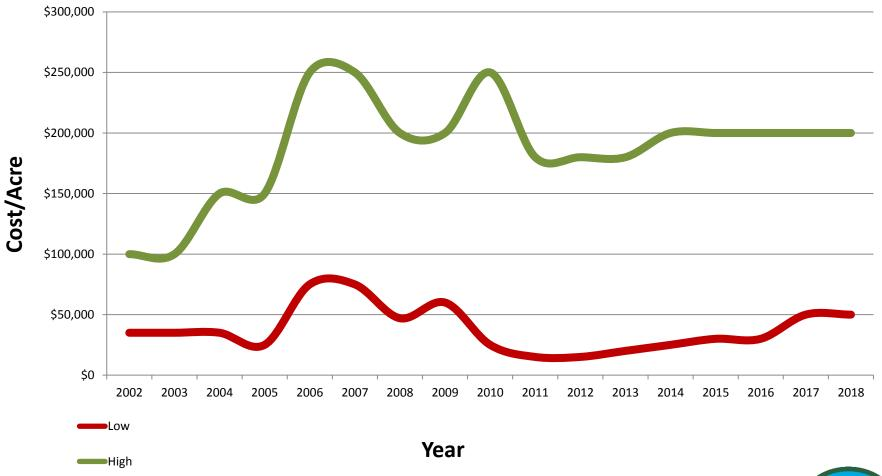




Irrigation District	Water Source/Cost	Sale Price per Acre	Sale Price Activity/Trend	Rent Range per Acre	Rental Activity/Trend
Salt River Project	Surface & Pump Surface: \$15/AF Pumped: \$46/AF Assess: \$32.69/AC	\$50,000 to \$200,000+ (Demand for development)	Increasing activity & Prices. (Non-Ag Influence –mostly infill.)	\$175 to \$300, Higher end of range indicates use for specialty crops	All Rented (Very little left for AG)/ Increasing within the range.
Buckeye I.D. (Southwest Valley Metro Fringe Area)	Surface & Pump Surface: \$18/AF Assess: \$7.32/AC	\$25,000 to \$70,000+	Increasing activity/ increasing prices.	\$175 to \$325	All Rented/ Increasing Trend within the range.
Roosevelt I.D. (West Valley Metro Fringe Area)	Surface & Pump \$47.50/AF Assess: \$27.10/AC Wells: \$30-\$55/AF	\$20,000 to \$100,000+	Increasing activity & prices. (Non-Ag Influence –mostly infill.)	\$125 to \$225	All rented/Stable.
Roosevelt W.C.D. (Southeast Valley Metro Fringe Area)	Surface & Pump \$30/AF Wells: \$38-\$65/AF Assess: \$140/AC.	\$100,000 to \$200,000+ (Demand for development)	Increasing activity & prices. (Non-Ag influence)	\$150 to \$250+	All Rented/ Increasing within the range.
Harquahala Valley I.D. (Non Metro Area 65 miles west of Phoenix)	Surface & Pump CAP: \$69.50/AF Wells: \$42-\$55/AF Assess: \$16.10/AC	\$6,500 to \$10,000 (Invest/Spec. Demand)	Minor activity	\$80 to \$200 Varying w/water supplies \$100 to \$150 is typical.	Stable/ Increasing, especially for those farms with adequate well water supplies.
Queen Creek I.D. (SE Valley Metro Fringe Area)	Surface & Pump CAP: \$53/AF. Wells: \$48 - \$85/AF Assess: \$0/AC	\$100,000 + (Invest/Spec. Demand)	Increasing activity & prices.	\$150 to \$250	Stable/Increasing within the range.
Maricopa Water District (NW Valley Area)	Surface & Pump Surface: \$42/AF Wells: \$45 - \$80/AF Assess: \$0/AC	\$50,000 to \$150,000+ (Demand for development)	Increasing activity & prices. (Suburban Non-Ag influence).	\$150 to \$400 Higher end of range indicates use for specialty crops	Stable/Increasing within the range
Tonopah I.D. (40 miles west of Phoenix)	Surface & Pump CAP: \$32/AF Wells: \$40 - \$80/AF Assess: \$1/AC	\$10,000+	Negligible activity.	\$150 to \$200	Stable/Increasing within the range
Desert Pump Farms (Non-District, Rainbow Valley, Aguila, Hyder, Gila Bend)	Pump (Shallow to Deep Lift) \$30 to \$100/AF Assess: N/A	\$2,850 to \$5,000 to \$9,000 (Varying w/ water costs, supplies & location.)	Increasing activity & prices at the low end price point.	\$90 to \$400+ Varying w/ water costs and suitability for specialty crops.	Increasing/ Increasing, especially for those farms with adequate well water supplies and drip irrigation.
Arlington Canal Company	Surface: Surface: \$20/AF Assess: \$14/AC	No Activity	One sale in 2012	\$200 to \$350	Stable/ Increasing within the range.
Paloma Irrigation & Drainage District	Surface & Pump \$43/AF Assess. \$7.00/AC	\$9,000	Negligible.	\$150 to \$200, varying with soils and water.	Stable/ Increasing within the range.

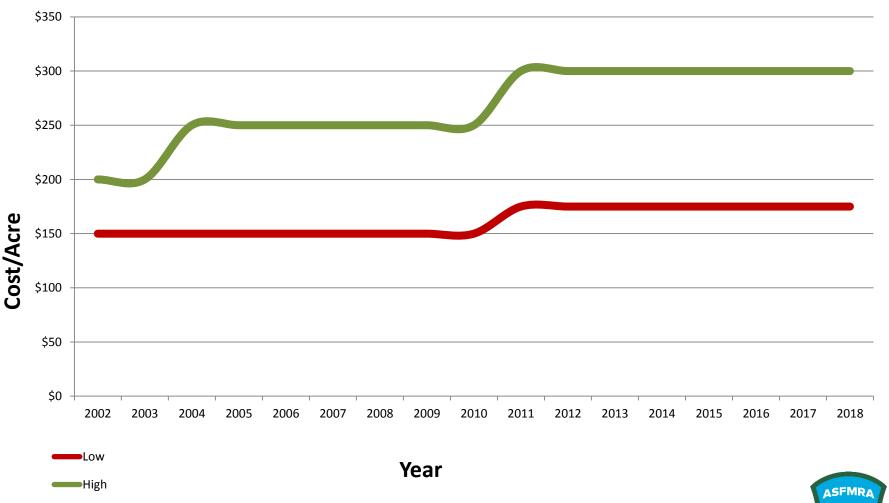
Salt River Project Water Users Assoc.





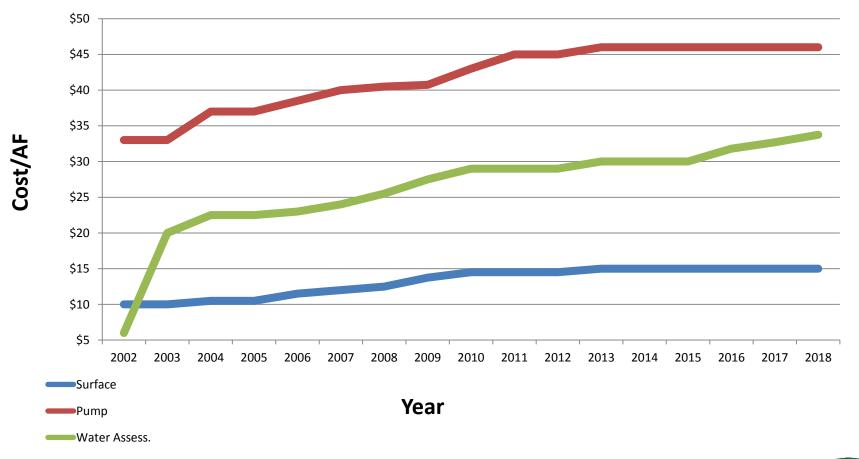


Salt River Project Water Users Assoc.





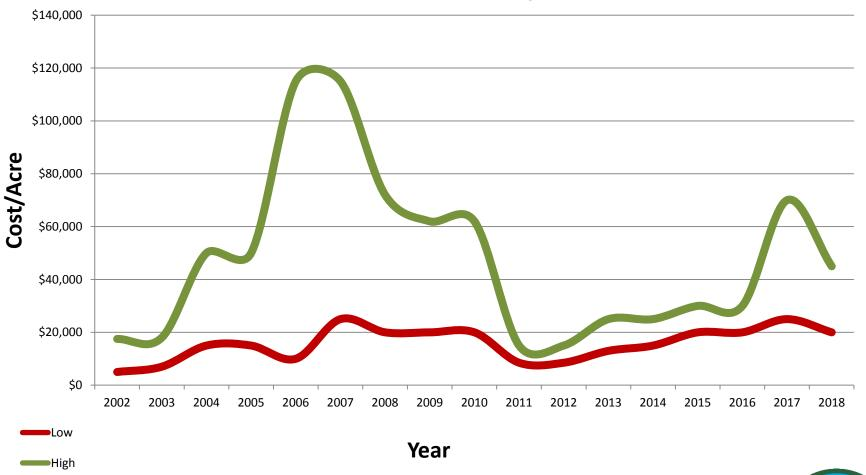
Salt River Project Water Users Assoc.





Buckeye I.D. (Metro Fringe & Non-Metro)

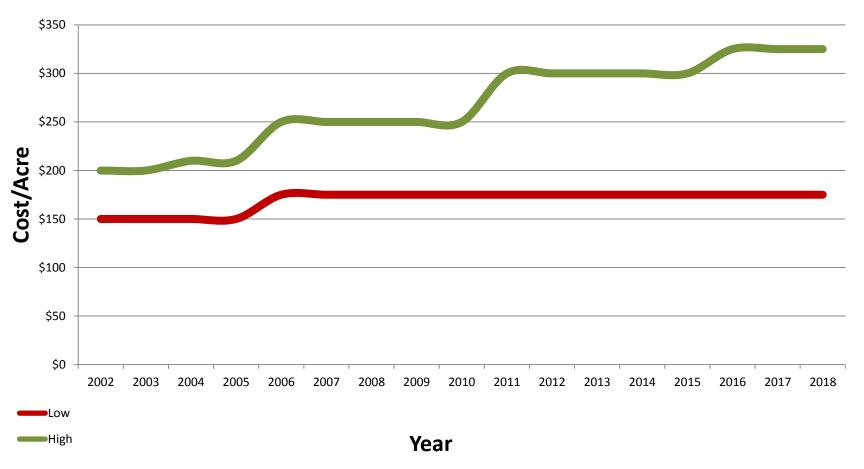






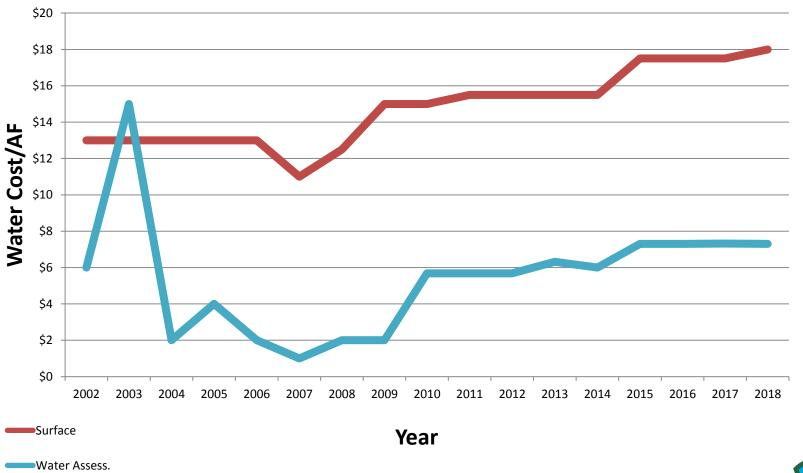
Buckeye I.D. (Metro Fringe & Non-Metro)







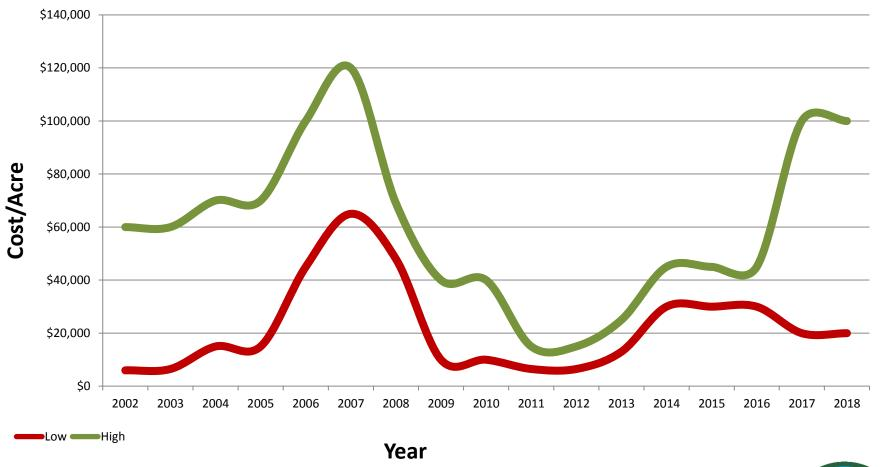
Buckeye I.D. (Metro Fringe & Non-Metro)





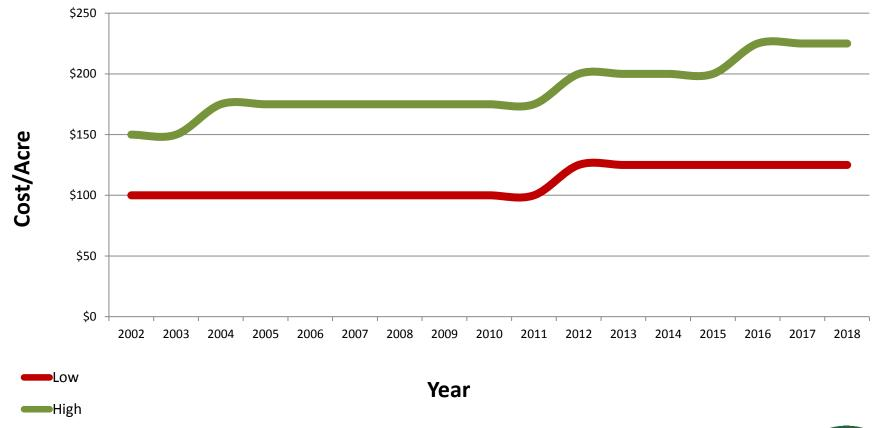
Roosevelt Irrigation District

Sale Price Value/Acre



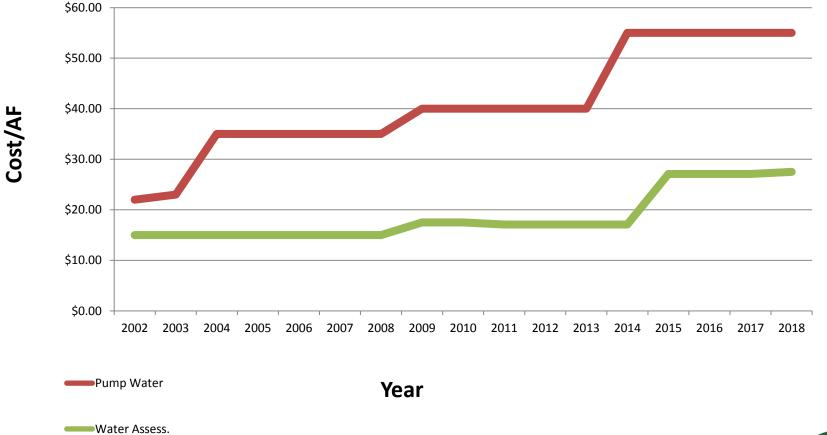


Roosevelt Irrigation District





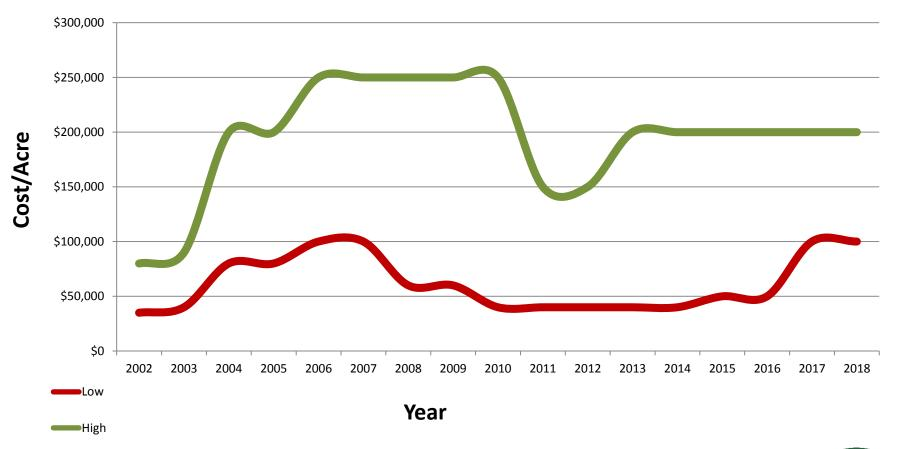
Roosevelt Irrigation District





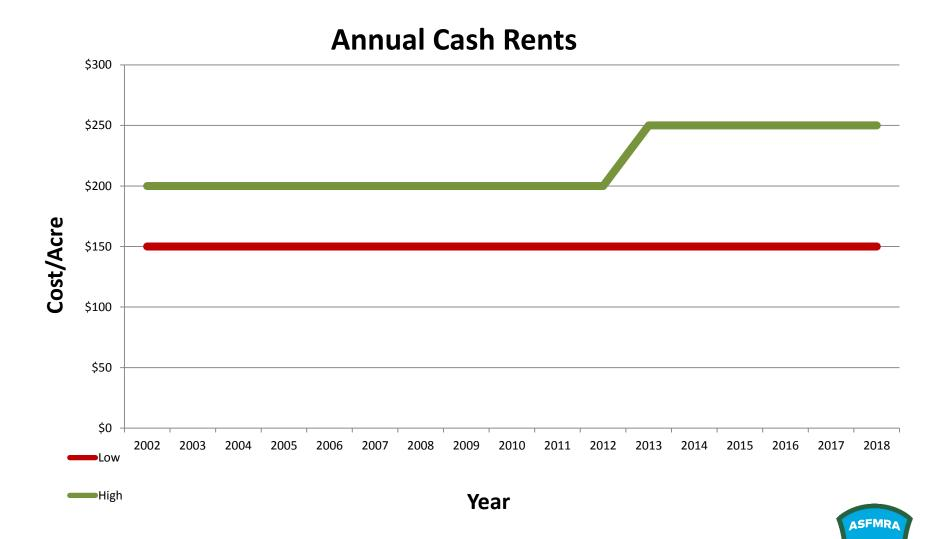
Roosevelt Water Conservation District

Sale Price Value/Acre



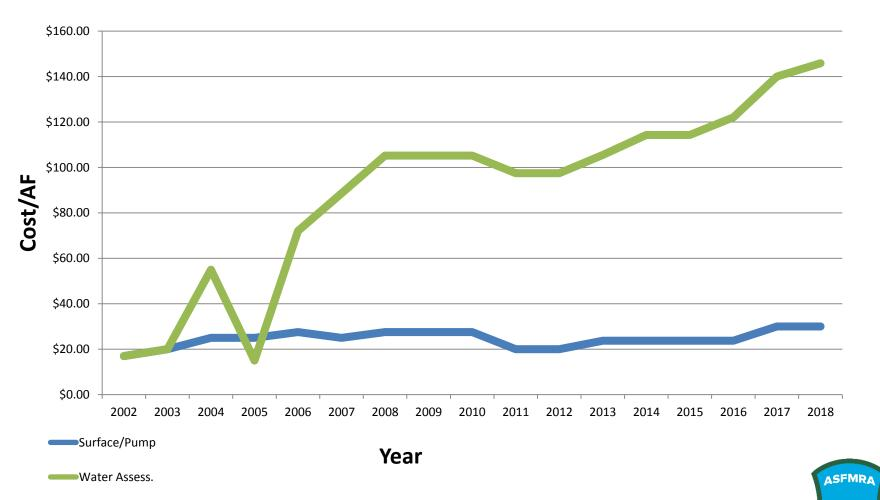


Roosevelt Water Conservation District



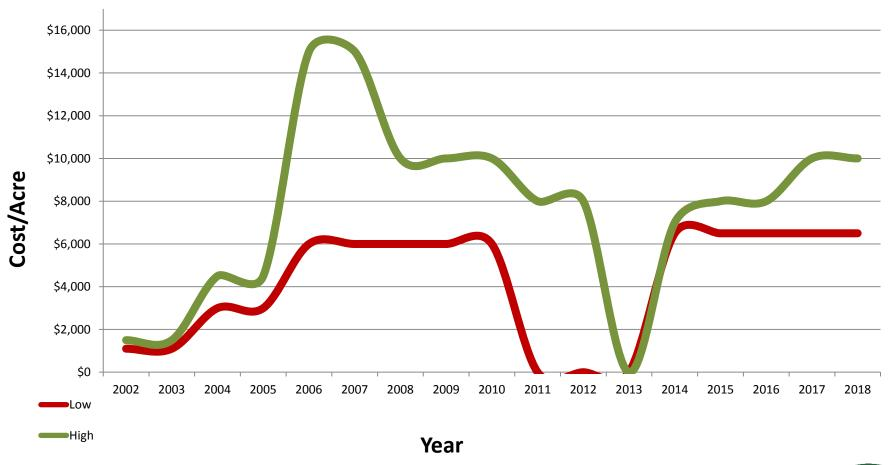
Roosevelt Water Conservation District





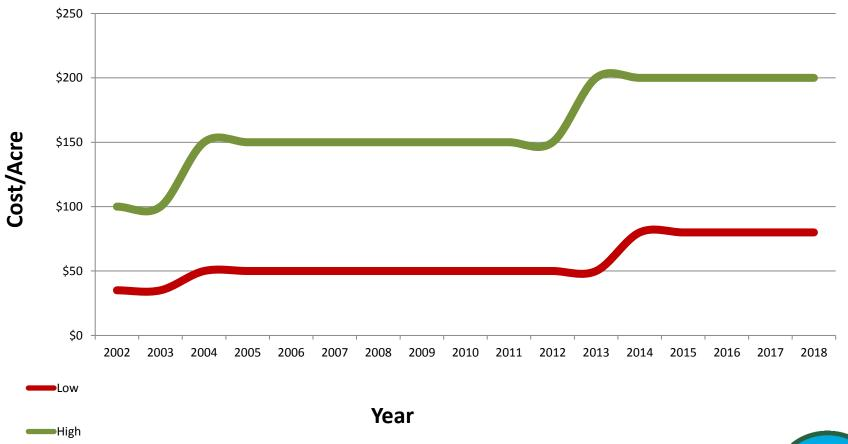
Harquahala Valley Irrigation District

Sale Price Value/Acre





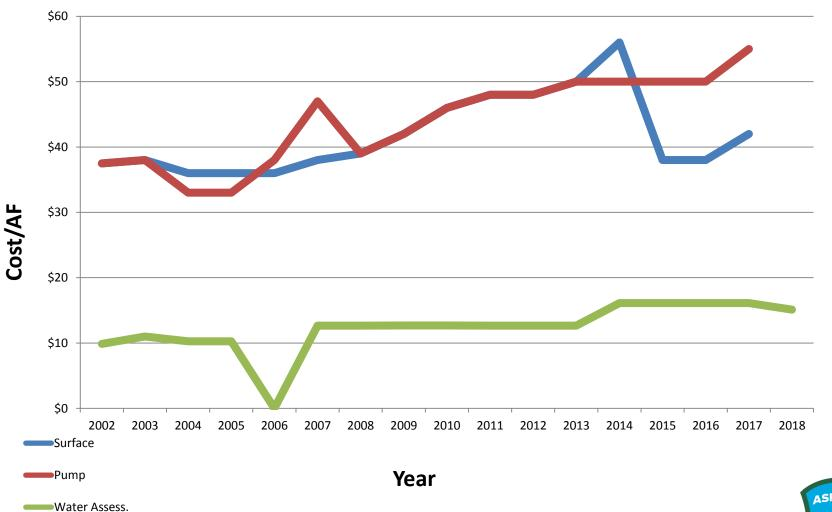
Harquahala Valley Irrigation District





Harquahala Valley Irrigation District

Average Water Cost



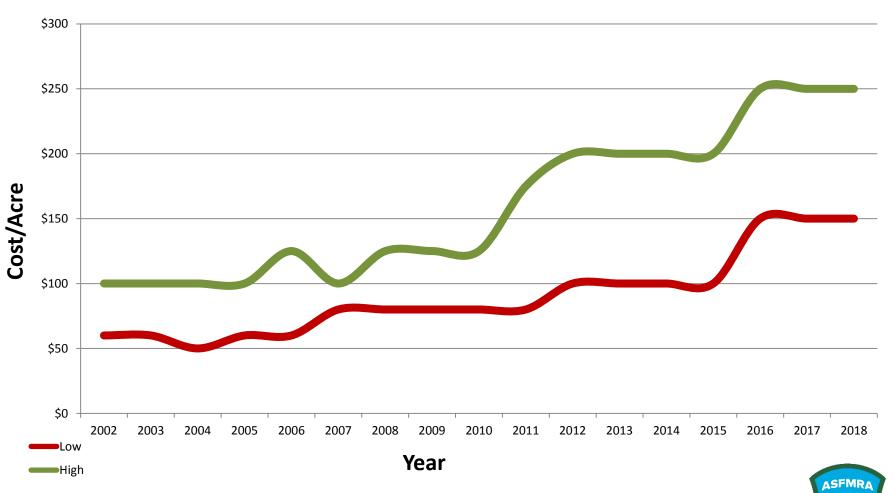


Queen Creek Irrigation District

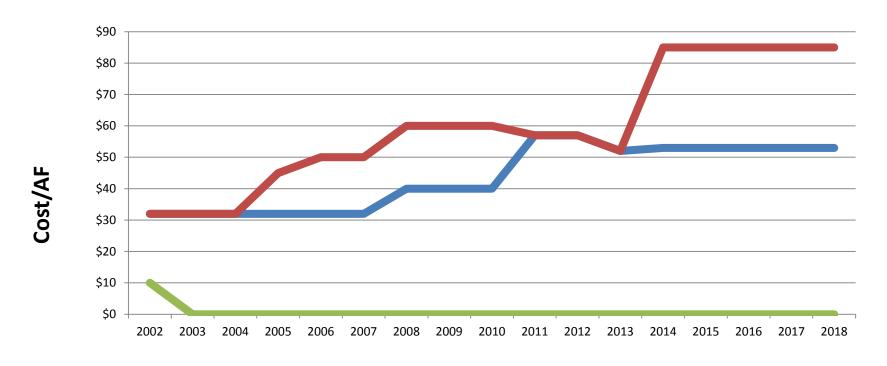




Queen Creek Irrigation District



Queen Creek Irrigation District

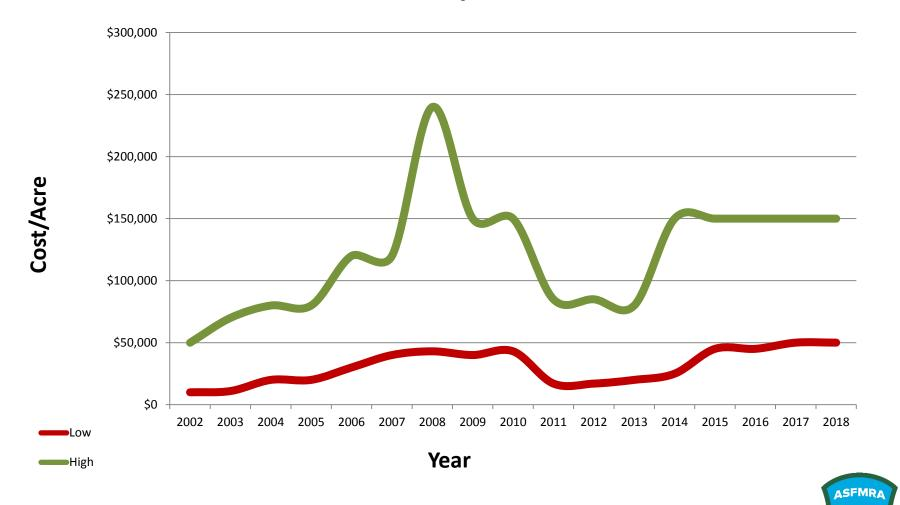




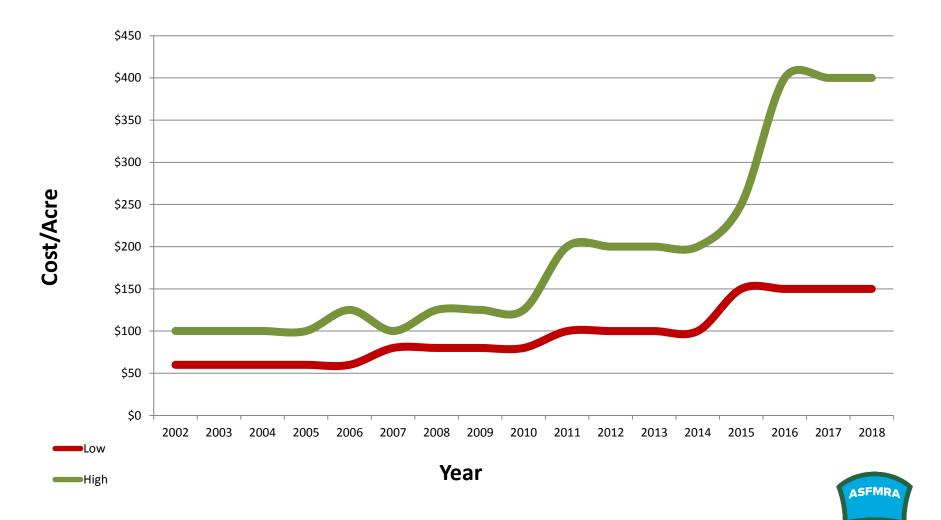


Maricopa Water District (NW Valley Metro Fringe Area)

Sale Price Value/Acre

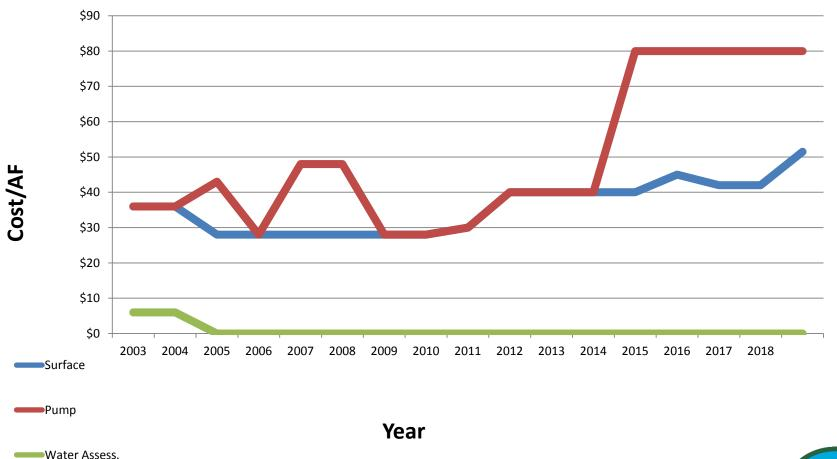


Maricopa Water District (NW Valley Metro Fringe Area)



Maricopa Water District (NW Valley Metro Fringe Area)

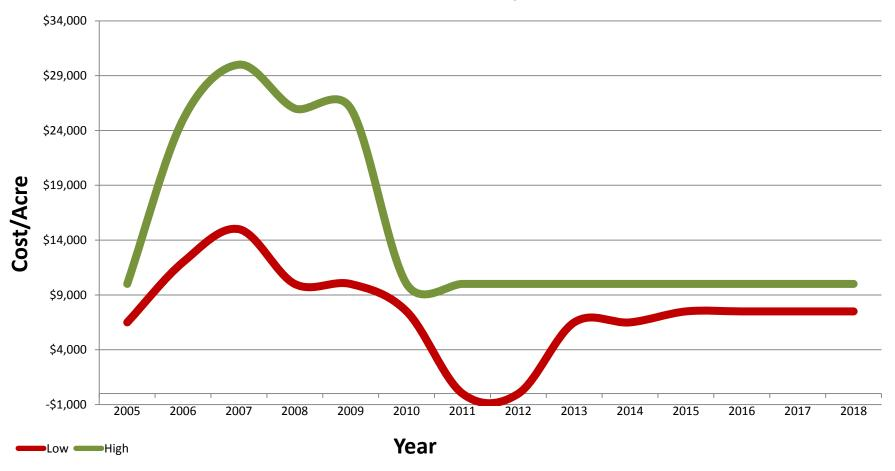






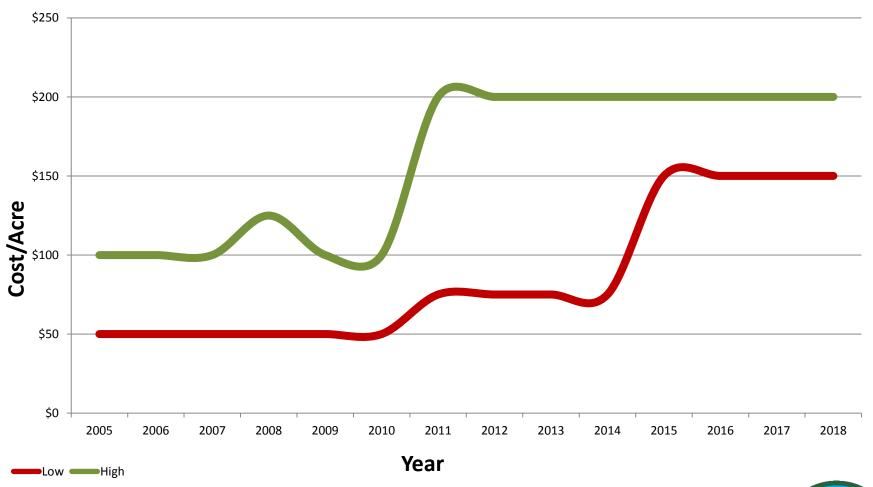
Tonopah Irrigation District

Sale Price Value/Acre



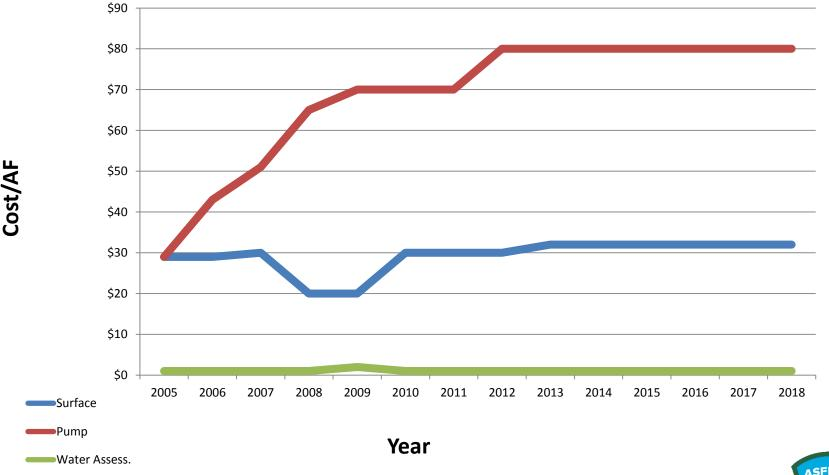


Tonopah Irrigation District





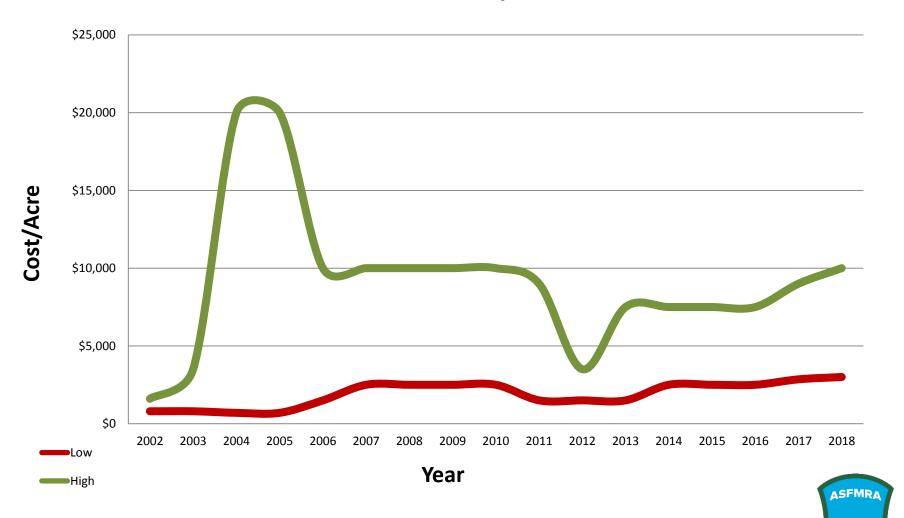
Tonopah Irrigation District



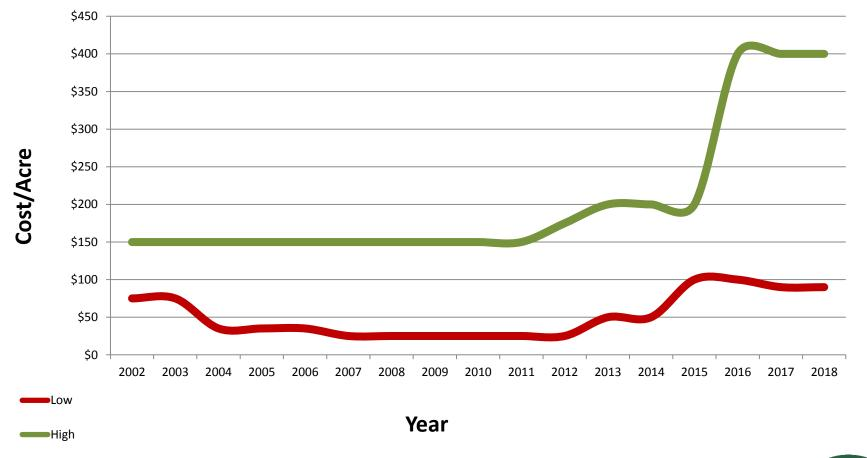


Desert Pump Farmland (Non-District, rural SW County)

Sale Price Value/Acre

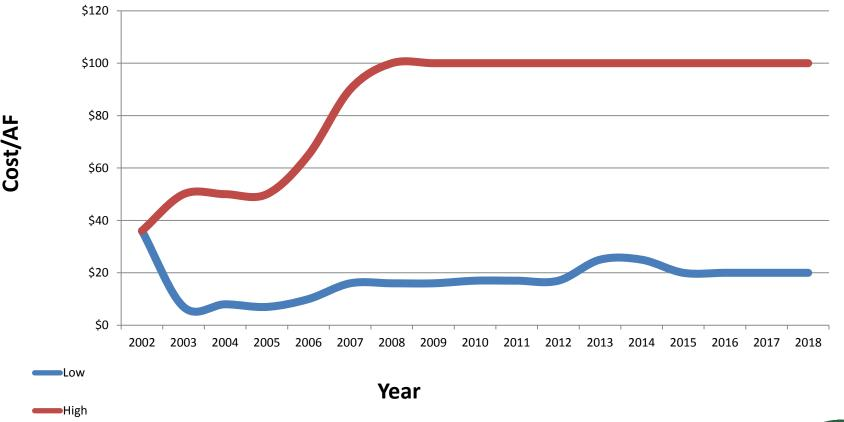


Desert Pump Farmland (Non-District, rural SW County)



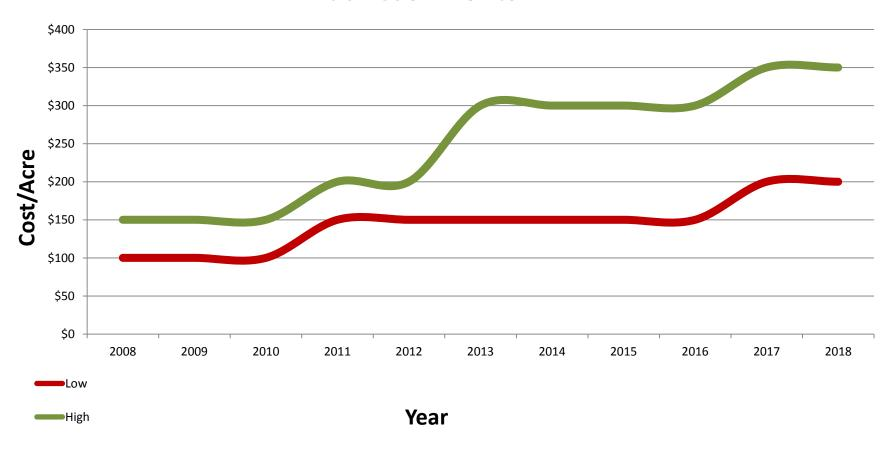


Desert Pump Farmland (Non-District, rural SW County)





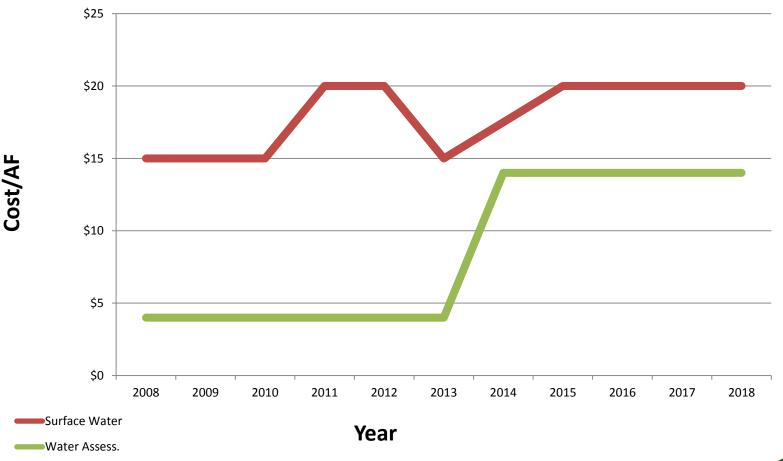
Arlington Canal Company





Arlington Canal Company

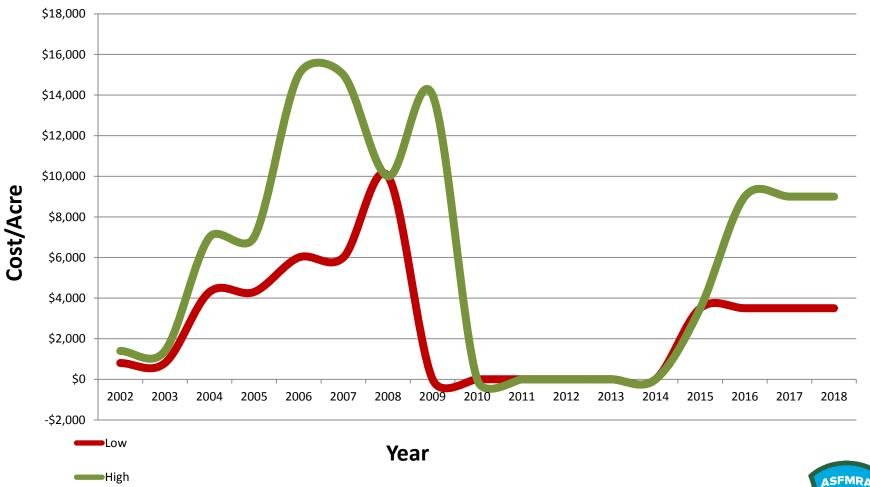






Paloma Irrigation and Drainage District

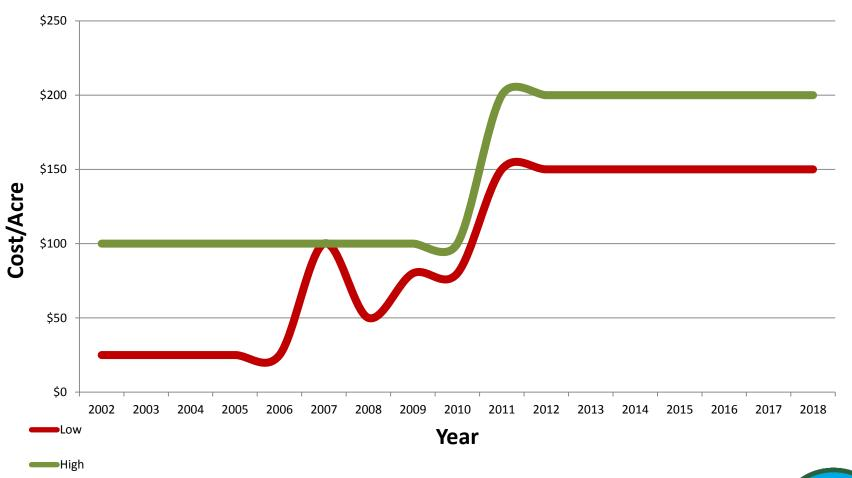






Paloma Irrigation and Drainage District







Paloma Irrigation and Drainage District

